Flood Hazard Minimization Efforts



Latham Photo Nelson Kepley/News & Record

January 19, 2021

Water Resources Department

GREENSBORO

Flood Hazards

- Hurricanes
- Historic Rains
- Historic Flooding
 - Homes
 - Roads
 - Businesses

Year	Rainfall							
	Total							
2018	64.11"							
2020	63.36"							
2003	62.32"							
1908	56.59"							
1975	56.51"							



WEATHER

One of the wettest years in Triad history; 2020 on pace to finish Top 5

Watch

VERIF

2 WANTS TO KNOW

The Triad is already Top 10 with plenty of time left to go, and soaking rain is on the way this week.

Year	2009	2010	2011	2012	2013	2014	2015	2016	2017	2018	2019	2020
Drainage	129	199	250	239	254	225	326	358	327	278	453	403

DRO PURPOSE DRIVEN | PEOPLE CENTERED | DATA INFORMED

Hazard Mitigation

Overview

PURPOSE DRIVEN | PEOPLE CENTERED | DATA INFORMED

- Floodplain Ordinance Update
- Flow Monitoring
- Watershed Studies
- Infrastructure Improvements
- Ongoing Efforts
- Challenges & Opportunities



South Buffalo Creek

Flood Damage Prevention Regulations

Ordinance Changes

- Increase the elevation of the structure from one foot to two feet of freeboard
- Decrease Substantial damage and improvement

National Flood Insurance Program and Community Rating System (CRS)

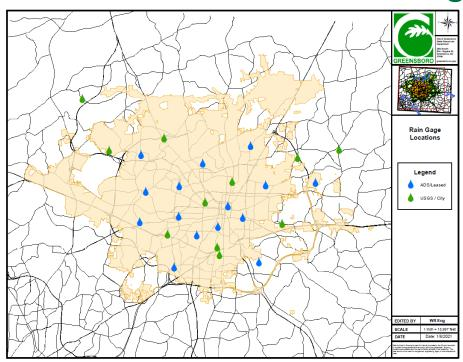
Resilience

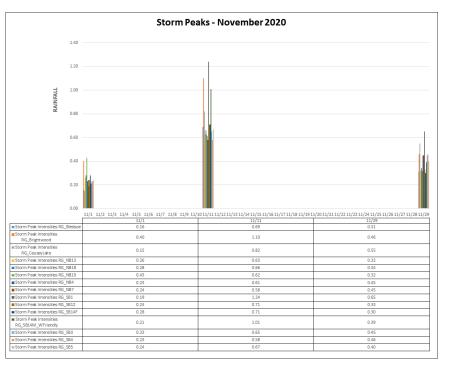


Latham Park Manor, Photo by Lynn Hey/News & Record

GREENSBORO PURPOSE DRIVEN | PEOPLE CENTERED | DATA INFORMED

Flow Monitoring - Collection System Monitoring Services





GREENSBORO PURPOSE DRIVEN | PEOPLE CENTERED | DATA INFORMED

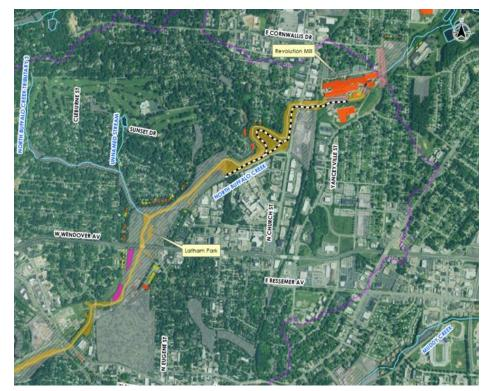
Watershed Modeling

Watershed Studies & Models

- Future conditions analysis
- Alternatives to reduce risk

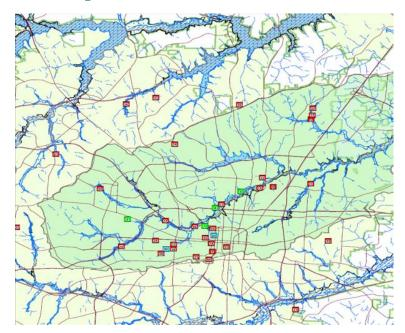


PURPOSE DRIVEN | PEOPLE CENTERED | DATA INFORMED



Infrastructure ImprovementsStream ProjectsPipes & Culverts





GREENSBORO PURPOSE DRIVEN | PEOPLE CENTERED | DATA INFORMED

Ongoing Efforts, Challenges and Opportunities

Ongoing Efforts:

- Property Acquisition Program
- FEMA Grant Support
- Comprehensive Plan

<u>Challenges:</u>

- Climate change
 - More frequent/severe storms
- New flood maps
 - More structures in floodplain

GREENSBORO PURPOSE DRIVEN | PEOPLE CENTERED | DATA INFORMED

Regulations

Opportunities:

- More protective regulations
- Green infrastructure
- Partnering and outreach

